# **JOINT PUBLIC NOTICE**

January 19, 2015

United States Army Corps of Engineers New Orleans District Regulatory Branch Post Office Box 60267 New Orleans, Louisiana 70160-0267 State of Louisiana Department of Environmental Quality Water Quality Certifications Section Post Office Box 4313 Baton Rouge, Louisiana 70821-4313

(504) 862-1217 Project Manager Kenny Blanke Permit Application Number MVN 2006-2471-CQ (225) 219-3225
Project Manager
Ms. Elizabeth Johnson
WQC Application Number
WQC 060710-03

Interested parties are hereby notified that a permit application has been received by the New Orleans District of the U.S. Army Corps of Engineers pursuant to: [ ] Section 10 of the Rivers and Harbors Act of March 3, 1899 (30 Stat. 1151; 33 USC 403); and/or [X] Section 404 of the Clean Water Act (86 Stat. 816; 33 USC 1344).

Application has also been made to the Louisiana Department of Environmental Quality, Office of Environmental Services, for a Water Quality Certification (WQC) in accordance with statutory authority contained in LRS30:2074 A(3), and provisions of Section 401 of the Clean Water Act (P.L.95-17).

# TIME EXTENSION AND EXPANSION OF EXISTING AGGREGATE MINING OPERATION IN SAINT HELENA PARISH

**NAME OF APPLICANT**: Dolese Bros. Company, c/o ARCADIS, Inc., attn: Lance Fontenot, 10352 Americana Drive, Baton Rouge, Louisiana 70816.

**LOCATION OF WORK**: On an approximate 914-acre tract, along the left descending bank of the Amite River, Sections 7, 18, 40, 61, 67, and 69, Township 4 South, Range 4 East, located at 1897 Louisiana Highway 63, within Pine Grove, Louisiana, in SAINT HELENA Parish, as shown on the enclosed drawings (Latitude 30.7182583 N Longitude -90.835955277 W. This project is located in USGS Hydrologic Unit Code (HUC) 08070202- Amite River HUC.

CHARACTER OF WORK: Extension of time for 5 years and permit modification requesting the expansion of the previously authorized Dolese Saint Helena sand and gravel mine (authorized under MVN-2006-2471-CZ on January 8, 2007; extended on November 18, 2011). Approximately 2.5 acres of jurisdictional bottomland hardwood wetlands and 1.8 acres of Other Waters of the United States would be directly impacted as a result of project implementation. Approximately 12.55 acres of previously dredged Other Waters of the United States would also be impacted as a result of the proposed time extension and permit modification. The applicant has claimed that the project has been designed to avoid and minimize impacts as much as possible. The applicant is proposing to compensate for the unavoidable impact by purchasing mitigation credits from an approved mitigation bank.

The comment period for the Department of the Army Permit and the Louisiana Department of Environmental Quality WQC will close **20 days** from the date of this joint public notice. Written comments, including suggestions for modifications or objections to the

proposed work, stating reasons thereof, are being solicited from anyone having interest in this permit and/or this WQC request and must be mailed so as to be received before or by the last day of the comment period. Letters concerning the Corps of Engineers permit application must reference the applicant's name and the Permit Application Number, and be mailed to the Corps of Engineers at the address above, ATTENTION: REGULATORY BRANCH. Individuals or parties may request an extension of time in which to comment on the proposed work by writing to the project manager or clicking on the project manager's name on the public notice grid on the web page. Any request must be specific and substantively supportive of the requested extension, and received by this office prior to the end of the initial comment period. The Section Chief will review the request and the requestor will be promptly notified of the decision to grant or deny the request. If granted, the time extension will be continuous to the initial comment period and, inclusive of the initial comment period, will not exceed a total of 30 calendar days. Letters concerning the Water Quality Certification must reference the applicant's name and the WQC Application number and be mailed to the Louisiana Department of Environmental Quality at the address above.

The application for this proposed project is on file with the Louisiana Department of Environmental Quality and may be examined during weekdays between 8:00 a.m. and 4:30 p.m. Copies may be obtained upon payment of costs of reproduction.

## **Corps of Engineers Permit Criteria**

The decision whether to issue a permit will be based on an evaluation of the probable impacts, including cumulative impacts of the proposed activity on the public interest. That decision will reflect the national concern for both protection and utilization of important resources. The benefit which reasonably may be expected to accrue from the proposal must be balanced against its reasonably foreseeable detriments. All factors which may be relevant to the proposal will be considered including the cumulative effects thereof; among those are conservation, economics, aesthetics, general environmental concerns, wetlands, historic properties, fish and wildlife values, flood hazards, floodplain values, land use, navigation, shoreline erosion and accretion, recreation, water supply and conservation, water quality, energy needs, safety, food and fiber production, mineral needs, considerations of property ownership and, in general, the needs and welfare of the people.

The U.S. Army Corps of Engineers is soliciting comments from the public, federal, state, and local agencies and officials, Indian Tribes, and other interested parties in order to consider and evaluate the impacts of this proposed activity. Any comments received will be considered by the U.S. Army Corps of Engineers to determine whether to make, modify, condition, or deny a permit for this proposal. To make this decision, comments are used to assess impacts on endangered species, historic properties, water quality, general environmental effects, and other public interest factors listed above. Comments are used in the preparation of an Environmental Assessment and/or an Environmental Impact Statement pursuant to the National Environmental Policy Act. Comments are also used to determine the need for a public hearing and to determine the overall public interest of the proposed activity.

The New Orleans District is unaware of properties listed on the National Register of Historic Places near the proposed work. The possibility exists that the proposed work may damage or destroy presently unknown archeological, scientific, prehistorical, historical sites, or data. Issuance of this public notice solicits input from the State Archeologist and State Historic Preservation Officer regarding potential impacts to cultural resources.

Our initial finding is that the proposed work would neither affect any species listed as endangered by the U.S. Departments of Interior or Commerce, nor affect any habitat designated as critical to the survival and recovery of any endangered species.

This notice initiates the Essential Fish Habitat (EFH) consultation requirements of the Magnuson-Stevens Fishery Conservation and Management Act. The applicant's proposal would result in the destruction or alteration of <u>NA</u> acres of EFH utilized by various life stages of red drum and penaeid shrimp. Our initial determination is that the proposed action would not have a substantial adverse impact on EFH or federally managed fisheries in the Gulf of Mexico. Our final determination relative to project impacts and the need for mitigation measures is subject to review by and coordination with the National Marine Fisheries Service.

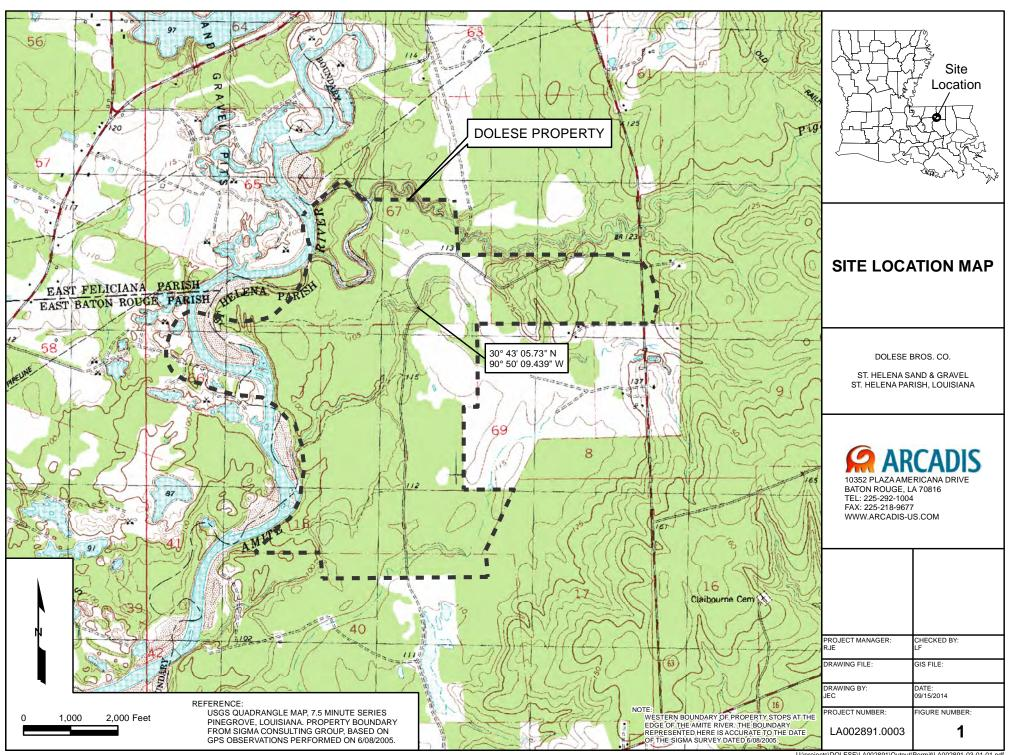
If the proposed work involves deposits of dredged or fill material into navigable waters, the evaluation of the probable impacts will include the application of guidelines established by the Administrator of the Environmental Protection Agency. Also, a certification that the proposed activity will not violate applicable water quality standards will be required from the Department of Environmental Quality, Office of Environmental Services, before a permit is issued.

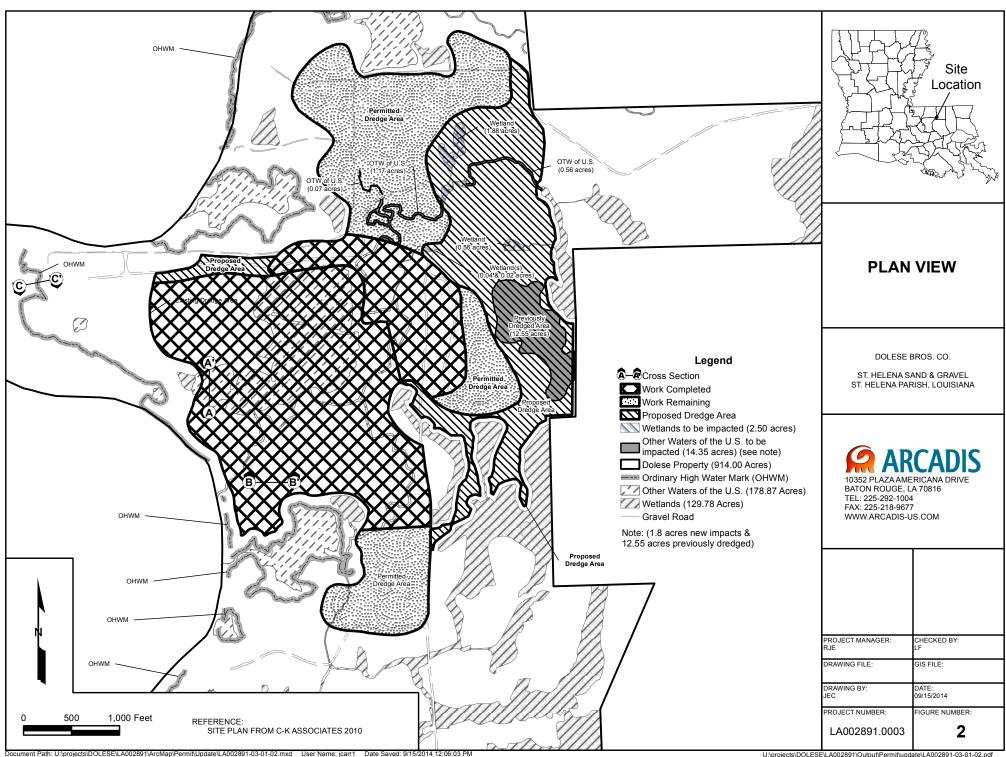
Any person may request, in writing, within the comment period specified in this notice, that a public hearing be held to consider this application. Requests for public hearings shall state, with particularity, the reasons for holding a public hearing.

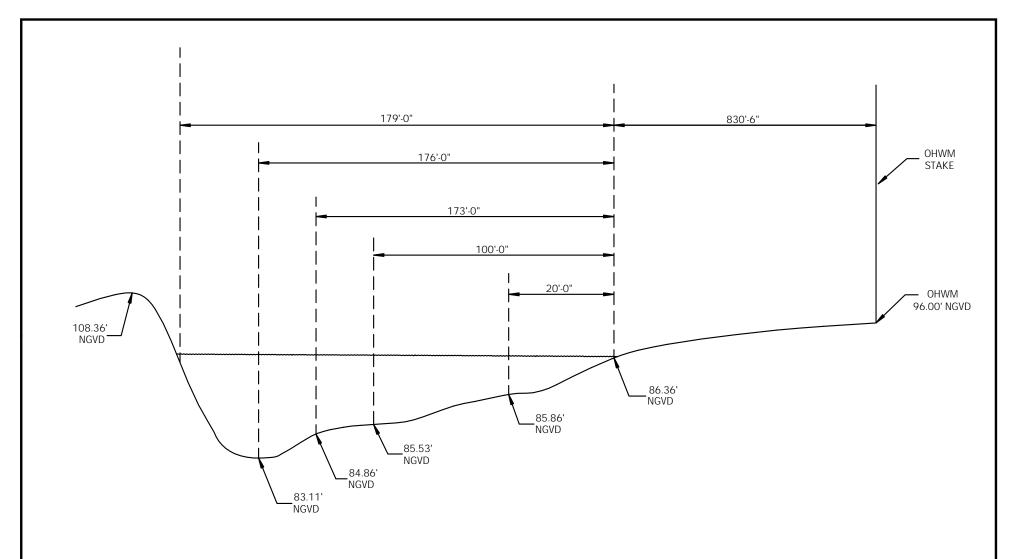
You are requested to communicate the information contained in this notice to any other parties whom you deem likely to have interest in the matter.

JOHN M. HERMAN
Chief, Central Evaluation Section
Regulatory Branch

Enclosure







NOTES: DRAWING NOT TO SCALE DATA PROVIDED BY DOLESE BROS. CO., 7-21-06.

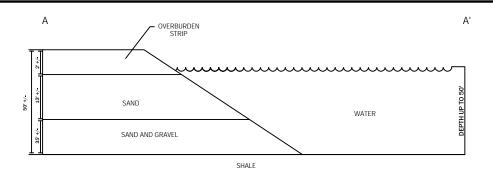
## SOURCE: C-K ASSOCIATES (FIGURE 5)



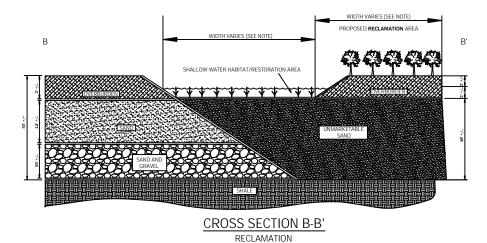
CROSS SECTION OF AMITE RIVER

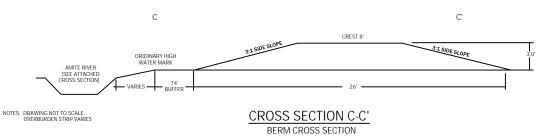
DOLESE BROS. CO. ST. HELENA SAND & GRAVEL ST. HELENA PARISH, LOUISIANA

Project Manager:	Completed By:
RJE	JEC
Task Manager:	Date:
	09/15/2014
Project No.:	Figure No.:
LA002891.0003	4



## CROSS SECTION A-A' LAND CLEARING AND DREDGING





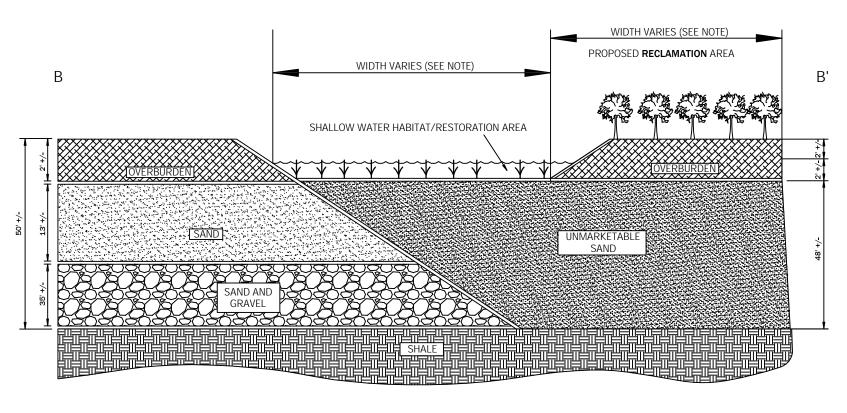
#### SOURCE: C-K ASSOCIATES (FIGURE 4)

10352 PLAZA AMERICANA DRIVE BATON ROUGE, LA 70816 TEL: 225-292-1004 FAX: 225-218-9677 WWW.ARCADIS-US.COM

CROSS SECTIONS
PROPOSED DREDGING

DOLESE BROS. CO. ST. HELENA SAND & GRAVEL ST. HELENA PARISH, LOUISIANA

Project Manager:	Completed By:
RJE	JEC
Task Manager:	Date:
	09/15/2014
Project No.:	Figure No.:
LA002891.0003	3
	1



CROSS SECTION B-B'

NOTES:

- 1) DRAWING NOT TO SCALE
- 2) OVERBURDEN STRIP VARIES
- 3) WIDTH OF SHALLOW WATER HABITAT VARIES AND WILL BE A MINIMUM OF 1 ACRE
- 4)WIDTH AND ELEVATION OF PROPOSED RECLAMATION AREA VARIES

#### SOURCE: C-K ASSOCIATES (FIGURE 6)



CROSS SECTIONS
PROPOSED
RECLAMATION

DOLESE BROS. CO. ST. HELENA SAND & GRAVEL ST. HELENA PARISH, LOUISIANA

Project Manager:	Completed By:
RJE	JEC
Task Manager:	Date:
	09/15/2014
Project No.:	Figure No.:
LA002891.0003	5